

Maps, text & images are copyright wildwalks.com | Thanks to OSM, NASA and others for data used to generate some map layers.

Solitary Kiosk and Restaurant

Solitary Restaurant offers fine dining in a heritage-listed building overlooking the beautiful Jamison Valley, as well as housing a kiosk for a more casual lunch. The kiosk is open for lunch 7 days a week, from 10am to 4pm (opens 11am weekdays in winter). The kiosk provides a casual dinning experience, with breakfast foods from \$10 and lunches around \$15 per dish. The restaurant is open for lunch 7 days from 12-4.30pm, and dinner on Fridays and Saturdays from 6pm. Light lunches start from \$14, and dinners from \$55 for a mouthwatering 2 course meal. Contact details - 90 Cliff Drive, Leura Falls Ph: 02 4782 1164. More info.

Jamieson Lookout

Jamieson Lookout is a fenced lookout at the east end of the Federal Pass track, and just off Prince Henry Cliff Walk. The lookout has a bench seat and provides great views up the Jamison Valley, along Kings Tableland escarpment and past Mount Solitary. The lookout is perched up on a large rock buttress, giving views unobscured by trees.

Fern Bower

Fern Bower is an especially pleasant part of the Blue Mountains National Park, protected from heat and providing a great environment for fern trees, bracken ferns and moss to thrive. Fern Bower is a signposted area along the Federal Pass walking track, just below Jamieson Lookout and next to Linda Creek. This is a nice place to stop, rest and enjoy the bird noises.

Lila Falls

Lila Falls is a thin waterfall on Linda Creek. The Federal Pass crosses the creek (on a bridge) in front of these falls, just below the intersection with the amphitheatre. The waterfall is not the most spectacular one in this valley, but it is a nice cool spot to catch your breath.

Marguerite Cascades

Marguerite Cascades are a series of small cascades finishing with a taller waterfall of a few metres height, dropping into a shallow sandy pool. The cascades are on Linda Creek and a small bridge crosses the creek at the base of the falls as part of the Federal Pass walking track. The cascades are a nice place to sit and listen to the water running and the local birds in this cool shady area.

Before You walk

Bushwalking is fun and a wonderful way to enjoy our natural places. Sometimes things go bad, with a bit of planning you can increase your chance of having an ejoyable and safer walk. Before setting off on your walk check

- 1) Weather Forecast (BOM Central Tablelands District)
- 2) Fire Dangers (Greater Sydney Region)
- 3) Park Alerts (Blue Mountains National Park)

4) Research the walk to check your party has the skills, fitness and equipment required

5) Agree to stay as a group and not leave anyone to walk solo

Think before you TREK

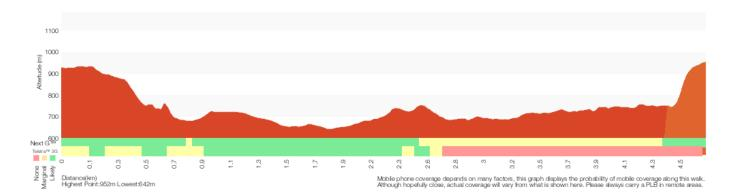
The 'Think before you TREK' program developed by NSW Police & NPWS promotes the benefits of planning ahead for your bushwalking trip by using an easy to remember acronym:

- **T** Take adequate supplies of food, water, navigation and first aid equipment.
- **R** Register your planned route and tell friends and family when you expect to return.
- Emergency beacon (PLB's) should be carried on walks with
- significant gaps in mobile coverage (check terrain profile).
- **K** Keep to your planned route and follow the map and walking trails.

Topo Maps

The maps provided on wildwalks are helpful, but there are times where you may need maps covering a broader area. Maps that cover this walk include;

1:50 000 Map Series:Six Foot Track 1:25 000 Map Series:89301S KATOOMBA 1:100 000 Map Series:8930 KATOOMBA



Grade

This walk has been graded using the AS 2156.1-2001. The overall grade of the walk is dertermined by the highest classification along the whole track.

	4 Grade 4/6 Hard track			
s and Length		4.4 km One way		
	Time	3 hrs 45 mins		
olice &	Quality of track	Rough track, where fallen trees and other obstacles are likely (4/6)		
	Signs	Directional signs along the way (3/6)		
rst	Experience Required	No experience required (1/6)		
vhen vith	Weather	Weather generally has little impact on safety (1/6)		
e). ting	Infrastructure	Generally useful facilities (such as fenced cliffs and seats) (1/6)		

Are you ready to have fun?

Please ensure you and your group are well prepared and equipped for all possible hazards and delays. Check park closures, weather information and Fire Danger Rating before setting out. Optional side trips and alternate routes noted are not included in this walks overall grade, length or time estimate. Please allow extra time for resting and exploring areas of interest. The authors, staff and owners of wildwalks take care in preparing this information but will not accept responsibility for any inconvenience, loss or injury you may experience. Please take care, have fun - Happy Walking.

Getting there You can get to Int of Cliff Drive and Prince Henry Cliff Walk (gps: -33.7216, 150.3195) by car or bus. Car: There is free parking available. You can get back from Scenic World (gps: -33.7286, 150.301) by car or bus. Car: There is free parking available.

Find up to date and more information inlcuding; travel directions, weather, park closures and walker feedback at http://wild.tl/fp

0 | Solitary Kiosk and Restaurant

Solitary Restaurant offers fine dining in a heritage-listed building overlooking the beautiful Jamison Valley, as well as housing a kiosk for a more casual lunch. The kiosk is open for lunch 7 days a week, from 10am to 4pm (opens 11am weekdays in winter). The kiosk provides a casual dinning experience, with breakfast foods from \$10 and lunches around \$15 per dish. The restaurant is open for lunch 7 days from 12-4.30pm, and dinner on Fridays and Saturdays from 6pm. Light lunches start from \$14, and dinners from \$55 for a mouth-watering 2 course meal. Contact details - 90 Cliff Drive, Leura Falls Ph: 02 4782 1164. More info.

0 | Int of Cliff Drive and Prince Henry Cliff Walk

 $(140 \ m \ 4 \ mins)$ From Cliff Drive, opposite the car park behind Solitary Restaurant, this walk follows the 'Prince Henry Cliff Walk to Federal Pass' sign, down the short set of wooden steps to the intersection with the Echo Tree Lookout track.

Turn right: From the intersection, the walk heads along the bush track, away from the Echo Tree Lookout, winding along the well-defined bush track for a short while before coming to the signposted intersection of the track to Leura Forest.

Turn left: From the intersection, this walk follows the 'Leura Forest' sign along the bush track, winding down the hill for a short while before dropping down a set of wooden steps, to the signposted intersection with the 'Jamieson Lookout' track.

0.14 | Optional sidetrip to Jamieson Lookout

(20 m 1 mins) Turn sharp left: From the intersection, this walk follows the 'Jamieson Lookout' sign along the short bush track to the rock shelf at the Jamieson Lookout. At the end of this side trip, retrace your steps back to the main walk then Veer left.

0.14 | Jamieson Lookout

Jamieson Lookout is a fenced lookout at the east end of the Federal Pass track, and just off Prince Henry Cliff Walk. The lookout has a bench seat and provides great views up the Jamison Valley, along Kings Tableland escarpment and past Mount Solitary. The lookout is perched up on a large rock buttress, giving views unobscured by trees.

0.14 | Int of Federal Pass and Jamieson Lookout Tracks

(90 m 3 mins) Continue straight: From the intersection, this walk follows the dirt path, heading down the long set of wooden and rocky steps. The walk winds down past a picnic chair under a cliff overhang, and continues down the steps into the valley and through the forest to the Fern Bower information sign.

0.23 | Fern Bower

Fern Bower is an especially pleasant part of the Blue Mountains National Park, protected from heat and providing a great environment for fern trees, bracken ferns and moss to thrive. Fern Bower is a signposted area along the Federal Pass walking track, just below Jamieson Lookout and next to Linda Creek. This is a nice place to stop, rest and enjoy the bird noises.

0.23 | Fern Bower

(340 m 14 mins) Continue straight: From the information sign, the walk follows the track down the steps, passing a 'Rich History' information sign before coming down to the signposted intersection with the Amphitheatre track, at the top of a metal staircase.

Turn right: From the intersection, this walk follows the 'Federal Pass Leura Forest' sign down the long metal staircase, to cross the bridge over Linda Creek in front of Lila Falls.

0.57 | Lila Falls

Lila Falls is a thin waterfall on Linda Creek. The Federal Pass crosses the creek (on a bridge) in front of these falls, just below the intersection with the amphitheatre. The waterfall is not the most spectacular one in this valley, but it is a nice cool spot to catch your breath.

0.57 | Lila Falls crossing

(180 m 11 mins) Continue straight: From the Lila Falls, this walk follows the track heading down the hill, winding down a wooden walkway keeping the creek to the left. The track hugs the rock wall and passes under a shallow overhang. The walk continues down a staircase, then turns back down into the gully where it come to the taller and slender Linda Falls. After passing Linda Falls the walk follows the wooden steps down through the gulley, crossing the creek again before heading down to the Marguerite Cascades.

0.75 | Marguerite Cascades

Marguerite Cascades are a series of small cascades finishing with a taller waterfall of a few metres height, dropping into a shallow sandy pool. The cascades are on Linda Creek and a small bridge crosses the creek at the base of the falls as part of the Federal Pass walking track. The cascades are a nice place to sit and listen to the water running and the local birds in this cool shady area.

0.75 | Marguerite Cascades

(320 m 11 mins) Continue straight: From the 'Marguerite Cascades', this walk follows the timber steps downhill, winding steeply for a short while until coming to an intersection with a faint track, marked with a timber 'Federal Pass' sign, just beside a foot bridge.

Veer right: From the intersection, this walk crosses Linda Creek just below a pleasant cascade using the foot bridge with a handrail. This walk then continues along the bush track that winds along the valley floor, to the signposted 'Leura Forest'. From here, the walk continues along the wide bush track, passing a few picnic tables, and winding through the forest to an open area with a large gazebo and an information sign at the intersection of the Federal Pass and the Dardenelles tracks.

1.07 | Leura Forest

Leura Forest is a great picnic area in the Jamison Valley at the junction of the Federal Pass and Dardenelles Tracks. This place was home to a popular tea house (also known as 'Lady Carrington Dining Hall') from the late 1800's. Today walkers can still enjoy the historic rotunda and the foundations of the original tea house. The picnic area provides a great rest spot under the shade of the lilli pilli and coachwood forest.

1.07 | Leura Forest (Int of Federal Pass and Dardenelles

(3.2 km 1 hr 33 mins) Continue straight: From Leura Forest, the walk follows the 'Federal Pass' sign towards 'Scenic Railway'. Shortly after crossing a small creek using a little bridge, the track begins to steadily go downhill then flatten out. The environment surrounding the bush track at this point is quite dense and, while very pretty, it is difficult to see views of the surrounding area, although there are occasional glimpses of Sublime Point Service Trail on the left. After a while, the track begins to steadily climb to a signposted intersection with 'Dardenelles Pass'. There are several signposts and a bench seat.

Veer left: From the intersection, the walk follows the 'Federal Pass' sign towards 'Scenic Railway', keeping the main cliffs on the right. Not long after the intersection, the track passes 'under the sisters' rock formation (signposted). From here, the track turns and continues along a relatively stretch and, at several points, passes some notable rock formations and caves embedded in the cliffs. There are occasional good views that are not shrouded by the trees. The walk continues until coming to the base of Katoomba Falls, crossing these using a metal bridge know as 'Cooks Crossing'. (Just across the bridge, there is a picnic table.)

Continue straight: From the intersection, this walk heads south-west away from Katoomba Falls along the bush track, soon passing the signposted 'Turpentine Tree'. Shortly after this tree, the track comes to an intersection with another bush track and set of stairs (on the right, signposted as 'Furber Steps').

4.24 | Alternate Route Int of Furber Steps and Scenic Rai

 $(700 \ m \ 24 \ mins)$ Turn right: From the intersection, this walk heads up the stairs. After the first section, the walk flattens out slightly as it zigzags up the hill. The track also goes under several large overhangs before coming to an intersection and a 'Vera's Grotto' sign.

Turn left: From the intersection, this walk follows the 'Scenic Skyway' sign up the wooden steps and across the short wooden boardwalk to the other side. The track continues with the hand railing on the left, until reaching the base of the Furber Steps. From here, the walk continues up the concrete steps, zigzagging steeply up the side of the cliff, until reaching the Furber Lookout at the base of the last flight of steps.

Continue straight: From the Furber Lookout, this walk heads up the concrete stairs, climbing to the top. The walk passes the 'Furber Steps' signpost and continues along the bush track, winding up along the side of the hill until coming to the intersection of the Furber Steps and the Lynes Point tracks.

Turn left : From the lookout, this walk follows the bush track, heading down the short metal staircase to the intersection of the Lynes Point bush track at the bottom.

Continue straight: From the lookout, this walk heads up the stairs, climbing to the top. Here it continues along the bush track, winding past a large rock overhang with a bench seat underneath and through the forest for a short while, to the signposted intersection of the 'Underfalls Walk'.

Continue straight: From the intersection, the track follows the bush track heading up the hill, winding up through the forest for a short while. Soon the track bends slightly around to the right and comes to the Rainforest Lookout, at the base of the set of wooden steps.

Turn left : From the Rainforest Lookout, this walk heads up the wooden steps, climbing to the top where it comes to a 'T' intersection with the 'Round Walk' track.

Turn left: From the intersection, this walk follows the 'Scenic Skyway' sign down the wooden steps, then flattens out for a short distance before continuing up the other side, climbing up the long, steep set of wooden steps. At the top, the walk comes to the intersection of the Round Walk and the Juliets Balcony track (unsignposted).

Veer right: From the intersection, this walk heads to the top of the metal stairs. The track then continues steeply up through the bush, climbing to Vanimans Lookout.

Turn left: From Vanimans Lookout, this walk heads up the wooden steps, climbing up the hill through the bush until it comes to the intersection with the Prince Henry Cliff Walk.

Turn left: From the intersection, this walk follows the only unsignposted bush track up the gentle hill. It winds up the wooden steps, bending around to the left until it flattens out at the intersection with the Scenic World footbridge. Continue straight: From the intersection, this walk heads along the wooden footbridge that winds around the back of the Scenic World multi-story car park, to the concrete footpath. The walk continues around the main building, climbing up some concrete steps to the main entrance of Scenic World.

4.24 | Int of Furber Steps and Scenic Railway Track


(170 m 4 mins) Continue straight: From the bottom of Furber Steps, this walk follows the 'To base of scenic railway' sign keeping the handrail on the left, and following the flat bush track. This track passes through a small gate over a metal bridge at the bottom of the Scenic Railway.

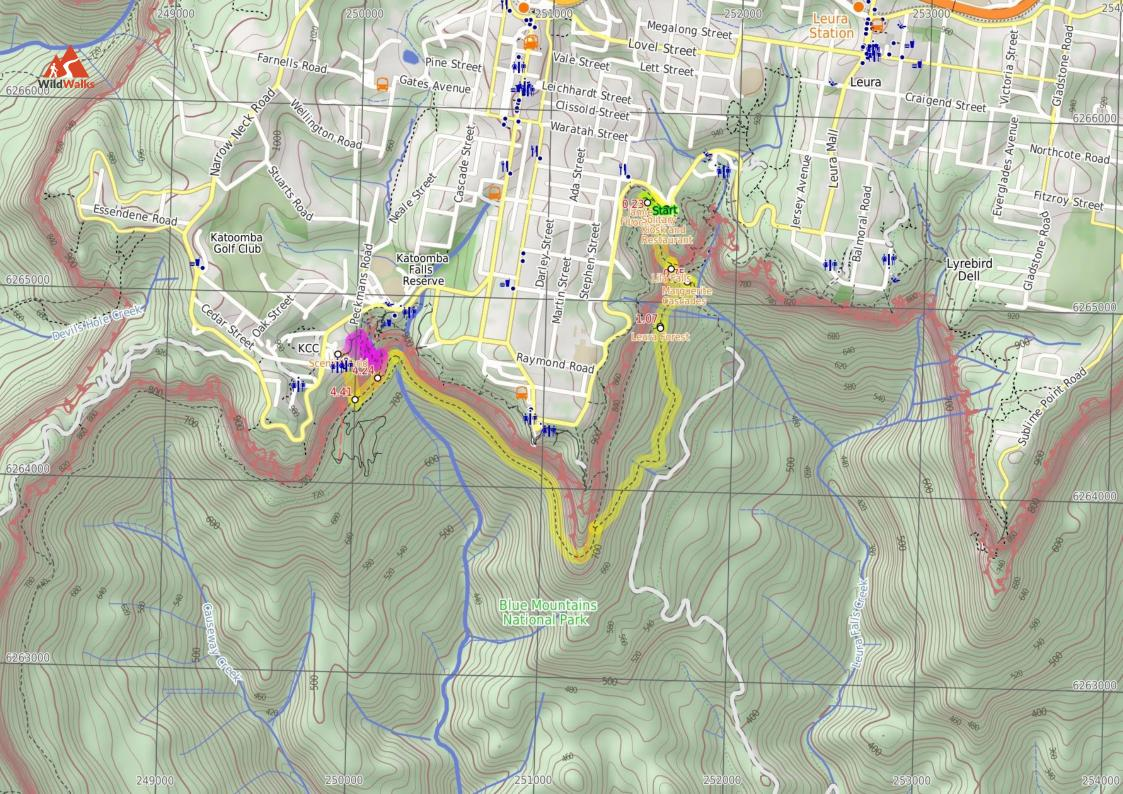
4.41 | Scenic Railway (Bottom Platform)

(300 m 26 mins) Turn left: From the bottom platform, this walk heads up to the cliff top using the Scenic Railway. Hang on tight! This 415m-long journey is the world's steepest railway. Use of the railway costs \$10 for adults and \$5 for children one-way. Last train normally at 4:45pm (opens at 9am). More info.

4.71 | Scenic World

Scenic World is one of the most renowned tourist attractions of Katoomba and the Blue Mountains. Located on the cliffs of the Jamison Valley , visitors can enjoy a ride on the Scenic Railway (the world's steepest incline railway) or the Scenic Cableway, into the Jamison Valley, and explore the Scenic Walkway from the base. Alternatively, the Scenic Skyway offers a bird's eye view over the valley, with a glass floor to enhance the experience. Scenic World also features a revolving restaurant, a cafe and a kiosk, in addition to the documentary theatre and souvenir shop. Rides can be purchased, starting from \$16 for adults and \$10 for children, and combination or family passes are available. <u>More info.</u>





Summary navigation sheet for the Federal Pass



km	From	Up/Dwn	h Length	Initial directions (Use full tracknotes and maps for more detail) WildWalks
Start	Int of Cliff Drive and Prince Henry Cliff Walk -33.7216,150.3195 (GR Katoomba, 516655)	9 -6	140 m 4 mins	From Cliff Drive, opposite the car park behind Solitary Restaurant, this walk follows the 'Prince Henry Cliff Walk to Federal Pass' sign, down the short set of wooden steps to the intersection with the Echo Tree Loo
0.14	Int of Federal Pass and Jamieson Lookout Tracks -33.721,150.3183 (GR Katoomba, 515655)	0 -6	20 m 1 mins	Optional sidetrip to Jamieson Lookout. Turn sharp left: From the intersection, this walk follows the 'Jamieson Lookout' sign along the short bush track to the rock shelf at the Jamieson Lookout.
0.14	Int of Federal Pass and Jamieson Lookout Tracks -33.721,150.3183 (GR Katoomba, 515656)	0 -36	90 m 3 mins	Continue straight: From the intersection, this walk follows the dirt path, heading down the long set of wooden and rocky steps.
0.23	Fern Bower -33.7217,150.3184 (GR Katoomba, 515655)	10 -168	340 m 14 mins	Continue straight: From the information sign, the walk follows the track down the steps, passing a 'Rich History' information sign before coming down to the signposted intersection with the Amphitheatre track, at th
0.57	Lila Falls crossing -33.7243,150.3198 (GR Katoomba, 517652)	37 -90	180 m 11 mins	Continue straight: From the Lila Falls, this walk follows the track heading down the hill, winding down a wooden walkway keeping the creek to the left.
0.75	Marguerite Cascades -33.725,150.3207 (GR Katoomba, 517651)	50 -14	320 m 11 mins	Continue straight: From the 'Marguerite Cascades', this walk follows the timber steps downhill, winding steeply for a short while until coming to an intersection with a faint track, marked with a timber 'Federal Pas
1.07	Leura Forest (Int of Federal Pass and Dardenelles Tracks) -33.7271,150.3192 (GR Katoomba, 516649)	317 -280	3.2 km 1 hr 33 mins	Continue straight: From Leura Forest, the walk follows the 'Federal Pass' sign towards 'Scenic Railway'.
4.24	Int of Furber Steps and Scenic Railway Track -33.7296,150.303 (GR Katoomba, 501646)	233 -36	700 m 24 mins	Alternate Route Int of Furber Steps and Scenic Railway Track. Turn right: From the intersection, this walk heads up the stairs.
4.24	Int of Furber Steps and Scenic Railway Track -33.7296,150.303 (GR Katoomba, 501646)	10 -15	170 m 4 mins	Continue straight: From the bottom of Furber Steps, this walk follows the 'To base of scenic railway' sign keeping the handrail on the left, and following the flat bush track.
4.41	Scenic Railway (Bottom Platform) -33.7306,150.3017 (GR Katoomba, 500644)	210 -8	300 m 26 mins	Turn left: From the bottom platform, this walk heads up to the cliff top using the Scenic Railway.